

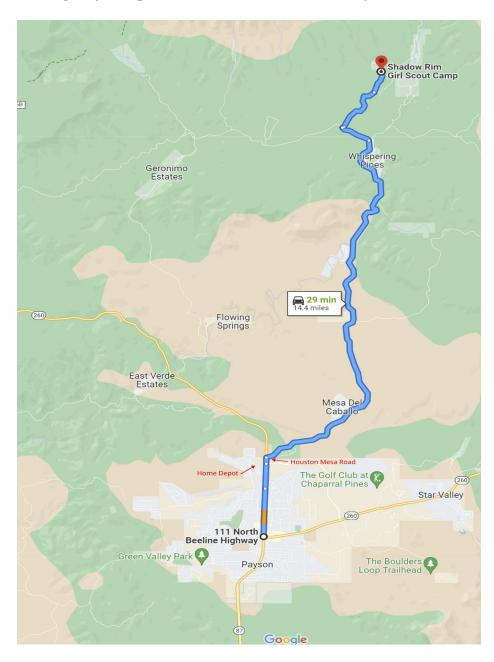
Orienteering Event Safety Plan Shadow Rim Payson, AZ



Event Director		Cell:
Cell Reception	Coverage maps indicate cell phone reception is 1 to 2 bars with spotty reception. 911 reception could require travel south to the Houston Mesa Road to get better coverage.	
Emergency Medical Service	Ambulance Police Fire Search	911 (reception is spotty and unreliable)
For Responders	Event Location - Registration Table	
	The Shadow Rim Girl Scout Camp is located ~15 mile Road. See directions below for details.	s north of Payson just off Houston Mesa
Event Location (UTM)	474255.79E, 3806754.87N, 12N	
Event Location (Lat/Long)	34.4019, -111.2801 34°24'06.8"N 111°16'48.4"W	
Event Location (Directions)	 To get to the Girl Scout camp from the intersection of AZ 87 and AZ 260 in Payson: Travel north 1.9 miles on AZ 87 to Houston Mesa Road. Turn right and travel north-ish on Houston Mesa Road for 10.1 miles to a stop sign. Turn left and travel 0.6 miles on FS64 to FS32. Turn right on FS32 and travel 1.2 miles to a fork in the road. Take the left fork and travel ~0.5 miles to the entrance to the Shadow Rim Girl Scout Camp. 	
Contacts		
Local Emergency Room Hospital	Banner Payson Medical Center (928) 471-3222 Emergency Room-Payson 807 S Ponderosa St, Payson, AZ 85541	Approximately 18 miles Directions: see Attachment 1 and 2
Park Ranger	Tonto National Forest Payson Ranger Station (928) 474-7900 - non emergency 1009 AZ-260, Payson, AZ 85541	
Police Department	Payson Police Department, (928) 474-5177 – non emergency 303 N Beeline Hwy # B, Payson, AZ 85541	
Fire Department	Payson Fire District Station 261, (928) 472-5120 - non-emergency 108 E Rancho Rd, Payson, AZ 85541	



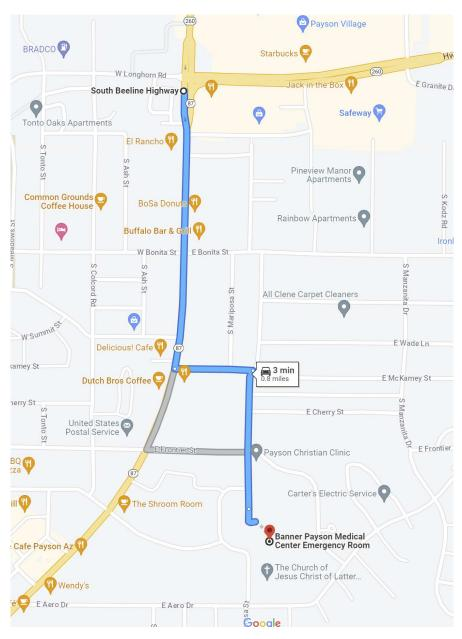
Attachment 1 Map to Local Emergency Hospital: From Shadow Rim to Payson






Attachment 2

Map to Local Emergency Hospital: From the Intersection of AZ 87 and AZ 260 to the Emergency Room:





Orienteering Event Safety Plan Shadow Rim Payson, AZ



\sim	Foll	Follow AZ-87 N to Houston Mesa Rd/Nf-199		
	4 mi	n (1.9 mi)		
	↑	Head north on AZ-260 W/AZ-87 N		
		1.2 mi		
	Φ	At the traffic circle, take the 2nd exit onto AZ-87 S $$		
		0.6 mi		
	Φ	At the traffic circle, take the 2nd exit onto AZ-260 W/AZ-87 N $$		
		0.1 mi		
 Continue on Houston Mes 		tinue on Houston Mesa Rd. Drive to Nf-32A		
	25 m	nin (12.5 mi)		
	¢	Turn right onto Houston Mesa Rd/Nf-199 () Continue to follow Houston Mesa Rd		
		10.1 mi		
	↑	Continue onto Fire Control Rd/Nf-64		
		0.6 mi		
	\rightarrow	Turn right toward Nf-32		
		194 ft		
	↑	Continue onto Nf-32		
		1.2 mi		
	۲	Turn left onto Nf-32A () Destination will be on the left		
		0.5 mi		